## ETSI TS 103 625 V1.3.1 (2023-03)



Emergency Communications (EMTEL);
Transporting Handset Location to PSAPs for
Emergency Communications - Advanced Mobile Location

# Reference RTS/EMTEL-0071 Keywords

emergency, handset, location, mobile, transport

#### **ETSI**

650 Route des Lucioles F-06921 Sophia Antipolis Cedex - FRANCE

Tel.: +33 4 92 94 42 00 Fax: +33 4 93 65 47 16

Siret N° 348 623 562 00017 - APE 7112B Association à but non lucratif enregistrée à la Sous-Préfecture de Grasse (06) N° w061004871

#### Important notice

The present document can be downloaded from: http://www.etsi.org/standards-search

The present document may be made available in electronic versions and/or in print. The content of any electronic and/or print versions of the present document shall not be modified without the prior written authorization of ETSI. In case of any existing or perceived difference in contents between such versions and/or in print, the prevailing version of an ETSI deliverable is the one made publicly available in PDF format at <a href="https://www.etsi.org/deliver">www.etsi.org/deliver</a>.

Users of the present document should be aware that the document may be subject to revision or change of status.

Information on the current status of this and other ETSI documents is available at <a href="https://portal.etsi.org/TB/ETSIDeliverableStatus.aspx">https://portal.etsi.org/TB/ETSIDeliverableStatus.aspx</a>

If you find errors in the present document, please send your comment to one of the following services: https://portal.etsi.org/People/CommiteeSupportStaff.aspx

If you find a security vulnerability in the present document, please report it through our Coordinated Vulnerability Disclosure Program:

<a href="https://www.etsi.org/standards/coordinated-vulnerability-disclosure">https://www.etsi.org/standards/coordinated-vulnerability-disclosure</a>

#### Notice of disclaimer & limitation of liability

The information provided in the present deliverable is directed solely to professionals who have the appropriate degree of experience to understand and interpret its content in accordance with generally accepted engineering or other professional standard and applicable regulations.

No recommendation as to products and services or vendors is made or should be implied.

No representation or warranty is made that this deliverable is technically accurate or sufficient or conforms to any law and/or governmental rule and/or regulation and further, no representation or warranty is made of merchantability or fitness for any particular purpose or against infringement of intellectual property rights.

In no event shall ETSI be held liable for loss of profits or any other incidental or consequential damages.

Any software contained in this deliverable is provided "AS IS" with no warranties, express or implied, including but not limited to, the warranties of merchantability, fitness for a particular purpose and non-infringement of intellectual property rights and ETSI shall not be held liable in any event for any damages whatsoever (including, without limitation, damages for loss of profits, business interruption, loss of information, or any other pecuniary loss) arising out of or related to the use of or inability to use the software.

#### **Copyright Notification**

No part may be reproduced or utilized in any form or by any means, electronic or mechanical, including photocopying and microfilm except as authorized by written permission of ETSI.

The content of the PDF version shall not be modified without the written authorization of ETSI.

The copyright and the foregoing restriction extend to reproduction in all media.

© ETSI 2023. All rights reserved.

## Contents

Intelle	ectual Property Rights	5
Forew	/ord	5
Moda	l verbs terminology	5
Introd	luction	5
1	Scope	6
2	References	
2.1	Normative references	
2.2	Informative references	
3	Definition of terms, symbols and abbreviations	
3.1	Terms	
3.2 3.3	SymbolsAbbreviations	
4	Overview	8
5	Handset Functionality	8
5.1	Positioning methods and time needed to precisely locate	
5.2	Triggered by emergency communication without impacting voice	
5.3	Availability of MSISDN	
5.4	Data connectivity	
5.5	Battery life	9
6	Location data and data transport	9
6.1	General	
6.2	Location data provision by the handset	
6.2.1	Data provided	
6.3	SMS transport	.11
6.3.1	SMS transport overview	.11
6.3.2	SMS Formats	
6.3.3	Security of SMS transport	
6.3.4	Roaming	
6.3.4.1		
6.3.4.2	E	
6.4	HTTPS	
6.4.1	Overview of using HTTPS	
6.4.2 6.4.3	General Format Security considerations	.13 15
6.4.4	Header	
6.4.5	Body	
6.4.6	Detailed Format	
6.4.6.1		
6.4.6.2		
6.4.7	Receipt of HTTPS Message by PSAP	
6.4.7.1		
6.4.7.2		
6.4.7.3		
6.4.7.4		
6.4.8	Limitations	.17
6.4.8.1	Availability of MSISDN	.17
6.4.8.2	Data connectivity	.17
7	Mobile Network capabilities	17
7.1	Simultaneous SMS/HTTPS and emergency voice	
8	Operational Guidance	
8.1	PSAP reception of location (location endpoint)	.18

History		24
Annex C (informative):	Management of location best practice by PSAPs	24
B.1 HTTPS fields		22
Annex B (normative):	HTTPS message format	22
Annex A (normative):	SMS Format	19
9 Next Generation 112		18

## Intellectual Property Rights

#### **Essential patents**

IPRs essential or potentially essential to normative deliverables may have been declared to ETSI. The declarations pertaining to these essential IPRs, if any, are publicly available for **ETSI members and non-members**, and can be found in ETSI SR 000 314: "Intellectual Property Rights (IPRs); Essential, or potentially Essential, IPRs notified to ETSI in respect of ETSI standards", which is available from the ETSI Secretariat. Latest updates are available on the ETSI Web server (https://ipr.etsi.org/).

Pursuant to the ETSI Directives including the ETSI IPR Policy, no investigation regarding the essentiality of IPRs, including IPR searches, has been carried out by ETSI. No guarantee can be given as to the existence of other IPRs not referenced in ETSI SR 000 314 (or the updates on the ETSI Web server) which are, or may be, or may become, essential to the present document.

#### **Trademarks**

The present document may include trademarks and/or tradenames which are asserted and/or registered by their owners. ETSI claims no ownership of these except for any which are indicated as being the property of ETSI, and conveys no right to use or reproduce any trademark and/or tradename. Mention of those trademarks in the present document does not constitute an endorsement by ETSI of products, services or organizations associated with those trademarks.

**DECT**<sup>TM</sup>, **PLUGTESTS**<sup>TM</sup>, **UMTS**<sup>TM</sup> and the ETSI logo are trademarks of ETSI registered for the benefit of its Members. **3GPP**<sup>TM</sup> and **LTE**<sup>TM</sup> are trademarks of ETSI registered for the benefit of its Members and of the 3GPP Organizational Partners. **oneM2M**<sup>TM</sup> logo is a trademark of ETSI registered for the benefit of its Members and of the oneM2M Partners. **GSM**<sup>®</sup> and the GSM logo are trademarks registered and owned by the GSM Association.

## **Foreword**

This Technical Specification (TS) has been produced by ETSI Special Committee Emergency Communications (EMTEL).

## Modal verbs terminology

In the present document "shall", "shall not", "should", "should not", "may", "need not", "will", "will not", "can" and "cannot" are to be interpreted as described in clause 3.2 of the <u>ETSI Drafting Rules</u> (Verbal forms for the expression of provisions).

"must" and "must not" are NOT allowed in ETSI deliverables except when used in direct citation.

## Introduction

One of the biggest challenges facing the Emergency Services is determining the location of mobile callers. Cell based location has been available to the Emergency Services since 2003. While cell data can help with verbal establishment of a caller's location, a more precise location will allow an even quicker emergency response.

Advanced Mobile Location (AML) allows use of native smart phone technology to pass (Assisted) GNSS or Wi-Fi<sup>TM</sup> based location data to Emergency Service PSAPs. These technologies can provide a location precision as good as 5 m outdoors (and averaging to within circular areas of ~25 m radius for indoor locations), a significant improvement on existing cell coverage provided by mobile networks, which average (across the UK as an example) circular areas of about 1,75 km radius.

The present document builds a second version on the Advanced Mobile Location. The AML initiative is described in ETSI TR 103 393 [i.1] and is now being used in an increasing number of countries to improve the precision and accuracy of a caller's location information for emergency communications from mobile handsets.

## 1 Scope

The present document describes the content and the transport methods used for AML messages with handset derived location information and associated data.

It also considers the future evolution of transport methods as PSAPs, networks and terminals become increasingly IP based.

## 2 References

#### 2.1 Normative references

References are either specific (identified by date of publication and/or edition number or version number) or non-specific. For specific references, only the cited version applies. For non-specific references, the latest version of the referenced document (including any amendments) applies.

Referenced documents which are not found to be publicly available in the expected location might be found at <a href="https://docbox.etsi.org/Reference/">https://docbox.etsi.org/Reference/</a>.

NOTE: While any hyperlinks included in this clause were valid at the time of publication, ETSI cannot guarantee their long term validity.

The following referenced documents are necessary for the application of the present document.

[1]	ETSI TS 123 040: "Digital cellular telecommunications system (Phase 2+) (GSM); Universal Mobile Telecommunications System (UMTS); LTE; 5G; Technical realization of the Short Message Service (SMS) (3GPP TS 23.040)".
[2]	Void.
[3]	IETF RFC 6442: "Location Conveyance for the Session Initiation Protocol".
[4]	Void.
[5]	ETSI TS 103 479: "Emergency Communications (EMTEL); Core elements for network independent access to emergency services".

- [6] <u>ETSI TS 123 038</u>: "Digital cellular telecommunications system (Phase 2+) (GSM); Universal Mobile Telecommunications System (UMTS); LTE; Alphabets and language-specific information (3GPP TS 23.038)".
- [7] <u>GSMA<sup>TM</sup> NG.119</u>: "Emergency communication".

### 2.2 Informative references

References are either specific (identified by date of publication and/or edition number or version number) or non-specific. For specific references, only the cited version applies. For non-specific references, the latest version of the referenced document (including any amendments) applies.

NOTE: While any hyperlinks included in this clause were valid at the time of publication, ETSI cannot guarantee their long term validity.

The following referenced documents are not necessary for the application of the present document but they assist the user with regard to a particular subject area.

[i.1] ETSI TR 103 393 (V1.1.1): "Emergency Communications (EMTEL); Advanced Mobile Location for emergency calls".

## 3 Definition of terms, symbols and abbreviations

#### 3.1 Terms

Void.

## 3.2 Symbols

Void.

#### 3.3 Abbreviations

For the purposes of the present document, the following abbreviations apply:

3GPP 3G (mobile) Partnership Project

AGNSS Assisted Global Navigation Satellite System

AML Advanced Mobile Location

ASCII American Standard Code for Information Interchange

CC Country Code
DCS Data Coding Scheme

GMLC Gateway Mobile Location Centre GNSS Global Navigation Satellite System

GSM Global System for Mobile

GSMA Global System for Mobile communications Association

HTTP HyperText Transfer Protocol HTTPS HyperText Transfer Protocol Secure ICCID Integrated Circuit Card Identifier

ID Identifier

IEI Information Element Identifier

IMEI International Mobile Equipment Identity
IMSI International Mobile Subscriber Identity

IP Internet Protocol

ISDN Integrated Services Digital Network

LOC Level Of Confidence
LS Location Server
LTE Long Term Evolution
MCC Mobile Country Code

MIME Multipurpose Internet Mail Extensions

MNC Mobile Network Code
MNO Mobile Network Operator
MSC Mobile Switching Centre

MSISDN Mobile Station International Subscriber Directory Number

NG Next Generation
NTP Network Time Protocol
OS Operating System
PDU Packet Data Unit

**PSAP** Public Safety Answering Point **Request For Comments RFC** Subscriber Identity Module SIM Session Initiation Protocol SIP **SMPP** Short Message Peer to Peer **SMS** Short Message Service **SMSC** Short Message Service Centre Time of Communication ToC Time of Positioning ToP **UCS** Universal Character Set UTC Universal Time Coordinated

VoLTE Voice over LTE

VoNR Voice over New Radio WGS World Geodetic System

### 4 Overview

AML functionality is triggered by an emergency communication (which is progressed normally by the handset and the network), and is designed to supplement the basic network location provided wherever possible, i.e. with some acknowledgement of limitations in GNSS or Wi-Fi™ availability for the handset and the time required to acquire location using GNSS.

Location information established by the handset, using its built-in GNSS and Wi-Fi<sup>TM</sup> connectivity, together with user plane assistance data from a handset-selected service where available, is transported (e.g. through use of SMS) to the Emergency Service PSAPs. Handsets can use more than one location technology to establish a location, for example the handset may combine location information from Cell and Wi-Fi<sup>TM</sup> sources to obtain the best possible, "hybridised", result.

It is important that AML does not interfere with the voice call so both the handset and mobile network shall be configured to be able to simultaneously support a standard 3GPP mobile emergency voice call, location determination using GNSS/Wi-Fi<sup>TM</sup> capabilities and SMS and/or HTTPS transmission of the location information over the 3GPP mobile network.

## 5 Handset Functionality

## 5.1 Positioning methods and time needed to precisely locate

GNSS, or Assisted GNSS, normally offers the best location information but is slower than other methods. At the other end of the spectrum cell based location is quick but typically returns a larger location area. The general rule is that PSAPs need the best data as long as it does not take too long to determine, so a 'send us what you have now' timeout [T1] is used.

T1 is the maximum time between the emergency communication being initiated and the location message being sent. T1 should be configurable with a T1 value selected in consultation with the provider of the AML functionality on the handset to give best balance between quicker availability to PSAPs and the even higher precision that may become available with a longer T1.

As soon as the emergency communication is initiated the handset shall immediately attempt to determine the best possible current location within the period set by the T1 timeout.

This should allow all location capabilities that the handset provides to be used, respecting the end user's preferences by enabling any capability not normally available only to assist for AML functions on an emergency communication, and subject to a battery check.

If it has not been possible to get a location from any method then a message shall be sent indicating that all positioning methods have failed.

## 5.2 Triggered by emergency communication without impacting voice

The AML software shall be integrated into all existing emergency communications mechanisms available on the handset including manual dial of 112 (or any other national emergency number specified for the mobile network and country being used), and use of the Emergency Call button (as appropriate).

In an emergency callers are often stressed or panicking so it is important that the AML functionality and transmission of the AML message shall be automatically triggered without any manual intervention by the user. The handset software shall be invisible to the users so as not to cause confusion when they are trying to get help, and so as not to attract attention from those who intend to abuse the facility. No record of the AML message shall be available to the user either during or after the emergency communication.

If an emergency SMS service, typically for deaf or hard of hearing users is provided in a country, then AML shall also be triggered by an emergency SMS message being sent.

## 5.3 Availability of MSISDN

PSAPs need to be able to match the voice call with the AML data, and to do so they use the Mobile Station International Subscriber Directory Number (MSISDN). The MSISDN is included within an SMS message so this is straightforward if SMS is used for AML transport. In some instances, the MSISDN can be accessed by the handset's AML functionality and, if AML is using HTTPS to transport the location data, it should be included in the HTTPS data string (see clause B.1).

## 5.4 Data connectivity

The mobile handset requires data connectivity to allow communication with servers operated by the providers of the phone's operating system that:

- a) provide assistance information to allow quick establishment of a GNSS position (AGNSS); and
- b) provide access to primarily crowd sourced databases for location information related to Wi-Fi<sup>TM</sup> access points.

In addition such a data connection may support one of the transport mechanisms for AML using an HTTPS message (see clause 6.4).

This data connectivity can be through the mobile network or Wi-Fi<sup>TM</sup> access points.

Without such a data connection AML messages are still possible using a GNSS location (without assistance) and SMS transport (see clause 6.3).

## 5.5 Battery life

Before invoking the AML functionality, the handset should check there is sufficient battery life so that the caller can still make a short 5 minute voice call. The priority in the emergency situation is to allow voice connection to the PSAP.

## 6 Location data and data transport

#### 6.1 General

In order for a PSAP to be able to process messages of a later version than the PSAP currently supports, the PSAP shall ignore all attributes that it cannot process.

## 6.2 Location data provision by the handset

## 6.2.1 Data provided

The following attributes are those that are normative for implementation using transport methods described in clauses 6.3 and 6.4:

AML is required to communicate a location in the form of a circle. The location and size of the circle
determined by the handset shall be communicated using the attributes of a WGS 84 latitude and longitude
measured in decimal degrees for the centre of the circle, and a radius measurement for the location circle in
metres. A precision of 5 decimal degrees should be provided which will equate to 1,1 m precision on the
ground.

- The Time of Positioning (ToP): The accuracy of this date and time is important as it will be used to filter out any messages that appear to be too old or have a time in the future. In the first instance the handset should attempt to use the time established by an NTP server, this should be possible if a network connection is available. If NTP is not available then GNSS can be used to give time. Only if these two methods fail then, as a last resort, the handset time and date can be used.
- The confidence level (1 % to 99 %) at which handset location is reported. The default is 1-sigma, or 68 % confidence, but it is common that more reliable results are required and the handset may be configured to report at confidence levels of 90 % or 95 %. The selection of a common confidence level for location reporting makes it easier for the end point operator to make comparisons between locations being provided by multiple sources. The predominant positioning method used to determine the location area is indicated as one of the following:
  - GNSS or AGNSS;
  - Wi-Fi<sup>TM</sup> signals;
  - Cell:
  - Hybridised results shall be used and should be classified according to predominant location method. It shall also be indicated if it has not been possible to determine the location see annexes A and B.
- The SIM card identifier of the handset that has made the emergency communication (IMSI) and the identifier of the handset that made the emergency communication (IMEI):
  - For privacy reasons IMSI information is handled differently, depending upon the transport mechanism SMS/HTTPS as detailed in annexes A and B.
  - For privacy reasons IMEI information may also be handled differently, specifically when only SMS is used a partial IMEI may be sent as detailed in annex A.
- Mobile Country Code (MCC) of the network, used to confirm/determine the country in which the emergency
  communication was made.
- Mobile Network Code (MNC), to confirm/determine the mobile network used to make the emergency communication.

NOTE 1: The MCC and MNC of the network will normally be the same as the MCC and MNC within the IMSI. Differences between them indicate if the handset is roaming.

• A header attribute shall be used to differentiate AML messages from other emergency SMS messages and to also indicate a version number for the interface. For SMS transport, a Message Length attribute shall also be used - see annex A.

The following attributes are those that are optional for implementation using transport methods described in clauses 6.3 and 6.4:

• The Altitude shall be provided in metres (above the WGS 84 ellipsoid) together with the Altitude Variance that indicates the vertical variance, plus or minus, from given altitude.

NOTE 2: The WGS 84 ellipsoid is a reasonable approximation for the shape of the earth. Altitude above the WGS 84 ellipsoid can differ from the actual altitude above mean sea level.

• The Time of Communication (ToC) is the time when the user started the call. It will be used, together with the parameter ToP, to place the received messages in the right order. This attribute is specially important in case of multiple locations reception. The "time of emergency call" helps to match voice call, SMS and HTTP data.

## 6.3 SMS transport

#### 6.3.1 SMS transport overview

When SMS transport is selected (see clause 8), the standard mobile network SMS service shall be used to send the AML message from the phone to the SMSC (SMS Centre) within each mobile network (using normal 3GPP network standards).

The Short Message Peer-to-Peer (SMPP) open industry standard protocol for transfer of short message data outside mobile networks should then be used to transport the data from the SMSC to the SMS Aggregator (organization that aggregates SMS messages from various mobile networks).

The Aggregator should then forward the message to the PSAP using an Aggregator-defined format, typically an HTTPS post message that includes all the AML data, including the MSISDN which forms part of the SMS message. The PSAP then makes the AML location available to be used to supplement the location available from the mobile network. Either the Aggregator or the PSAP operating the AML Reception server may decode the binary data within the SMS payload-see clause 6.3.2.

Figure 1 shows how the AML location may reach a PSAP organization. The exact details for how AML information is made available to the PSAP that has received the associated voice call will vary from country to country, depending on how PSAPs are organized in that country. This is considered further in clause 8.

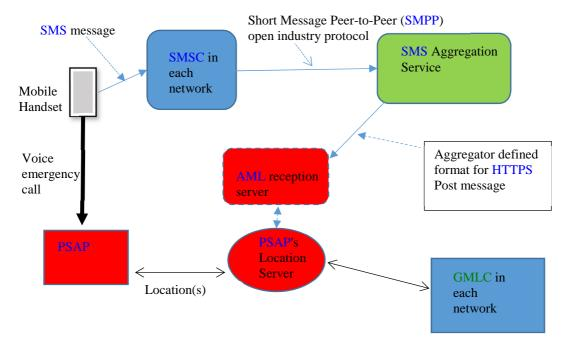


Figure 1: Example of AML location path to reach a PSAP

Figure 2 gives an example of the SMS message used in the AML solution.

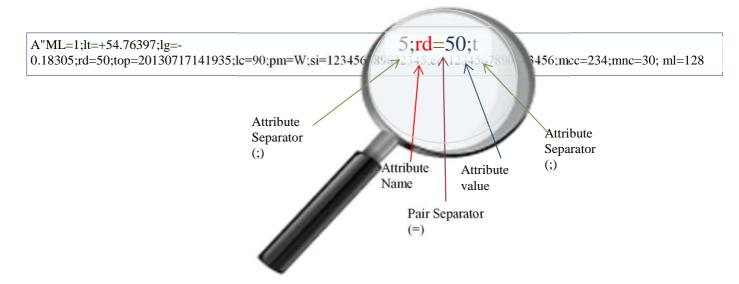


Figure 2: Example of SMS message for AML

More important attributes (latitude, longitude, radius) will appear at the beginning of the SMS with less important attributes towards the end. Table A.1 gives a detailed description of each attribute with the ordering of attributes in the table also how they should normally appear in the SMS.

To assist with compatibility, servers shall be able to process the attributes in any order in which they are received. Servers shall also be able to ignore any attributes that are not recognized while still processing the other attributes.

The example in figure 2 is encoded per the rules of annex A. It should be noted that for privacy reasons only a partial IMSI consisting of only the MCC/MNC elements followed by zero values of the handset that has made the emergency communication is included. It should also be noted that for devices that only support SMS transport the IMEI may be also optionnally opfuscated.

#### 6.3.2 SMS Formats

It is important to note that 2 types of SMS are used to provide the AML location information. Which type of SMS is used may depend on the options open to handset manufacturers or Operating System (OS) providers to suppress a record of a sent AML location message on the handset:

- a) Regular SMSs are used by handset manufacturers providing their own OS and AML service. These handset manufacturers can readily suppress the AML messages from the "sent messages" section of the smartphone. The processing of such regular SMSs is widely known and not discussed further in the present document.
- b) So-called "Data SMS". The reason for choosing this type of SMS is to ensure that the Operating System (OS) will not automatically store a data SMS into the user's "sent messages" section. "Data SMS" is a particular subset of the SMS standard (ETSI TS 123 040 [1]). It is important to note that this is NOT an SMS message sent through a data connection, this is simply an SMS which contains a particular type of binary data format as a payload, and is addressed to a particular port on the receiving end (calling it a Data SMS is a bit of a misnomer for this reason). These types of SMS are not as familiar but are in common use by mobile networks, for example in setting the Voice Mail waiting indicator on a phone (or other network services), or for over the air handset updates, or for changes to SIM card settings.

As these "Data SMSs" are less familiar more detail is provided. The SMS sent from the handset to the mobile service centre (SMSC) is an SMS-SUBMIT (mobile originated) PDU type message. SMSCs are required to receive these messages without problems as they are part of the normal SMS standard. In the following, an SMS-SUBMIT message from the handset to the SMSC is considered, which follows normal SMS standards (ETSI TS 123 040 [1]).

The fields within an SMS message include: the SMSC number, sending address (caller's MSISDN), as well as the Protocol Data Unit type with a protocol identifier (00 - default short message), the DCS (data coding scheme), a time stamp and user data length. This is then followed by the User Data which is the AML message in this case.

The "Data SMS" is a subset of normal SMS that:

- Has the User-Data-Header-Indicator flag set in the PDU type field of the SMS message.
- Contains a User-Data-Header within the User-Data of the SMS.
- The User-Data-Header contains an application port address Information Element Identifier (IEI). The port number shall be fixed by each OS provider and made known to the PSAPs receiving AML messages.

Note that the particular Data Coding Scheme (DCS) is not specified here. The DCS is used to identify the encoding within the User-Data segment. There are three options currently for the DCS:

- GSM 7-bit default alphabet (which includes national language shift tables) and is used for regular text messages in Europe.
- UCS-2 (for 16 bit characters).
- 8-bit data.

If the selected DCS is 8-bit data, the standard does not make any particular guarantees about the details of the encoding. Given that the User-Data segment has a maximum of 140 bytes, and that the minimum size of a User-Data-Header that includes port information is 7 bytes (a length field plus 6 bytes to indicate the port number), this leaves a maximum of 133 bytes to encode the actual AML emergency message. In order to maximize the amount of information in the AML message, even if the 8-bit DCS flag is set, the encoding used by the OS provider should be the GSM 7-bit alphabet, with each 7-bit encoded element occupying only 7 bits, not 8 bits. So the AML information is packed using 7-bit characters, giving a maximum of 152 characters for the AML message, so the first 7 bits of the first byte make the first character, then the last bit of the first byte and the first 6 of the second make the second character and so on. The definition of the 7 bit encoding can be found in ETSI TS 123 038 [6] (see clause 6.1.2.1.1 specifically).

NOTE 1: The 7 bit encoding originally used by the AML in legacy implementations of Data SMS differs in one aspect from that expected in that when the AML message is encoded with ETSI TS 123 038 [6], it is done so in big endian byte order, rather than the expected little endian byte order. While continuing to support the originally used version, any new country implementations should follow the expected byte order of ETSI TS 123 038 [6].

The PSAP receiving the AML SMS message forwarded by the SMSC (and any SMS Aggregator in the chain) should decode the AML payload found in the User Data segment of the SMS using the above knowledge of how the message is constructed.

NOTE 2: Handsets do not store a "Data SMS", because these are addressed not only to a particular destination through the destination number, but to a particular port, and normally need particular data decoding. That port usually means a specific application of some sort on the receiver. It would therefore be inappropriate to store/show this as a regular SMS, as the "Data SMS" may only have been intended for one particular application, not the handset in general.

## 6.3.3 Security of SMS transport

SMS access to the mobile network is authenticated and is also encrypted over the air between the handset and the base station.

In terms of interception on the air interface there is a very low risk for individual users as AML SMS is only triggered when an emergency communication is made, which is a random event for individuals in any location.

## 6.3.4 Roaming

#### 6.3.4.1 International Roaming

For international roaming, there are challenges since an SMS is returned to the home country's SMS Centre for routing and the AML SMS is not received by the most appropriate PSAP, e.g. the PSAP receiving the voice call.

The approach to support AML for foreign users is to change SMS home routing paradigm and to force AML SMS to be routed via an SMSC in the visited network like described in GSMA NG.119 [7] (see section 3 - Advanced Mobile Location).

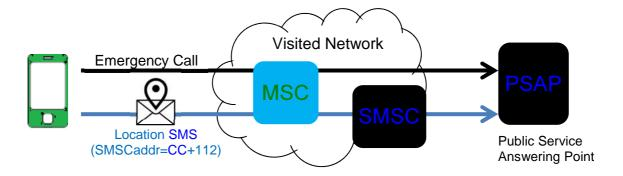


Figure 3: AML SMS for Roamers

Depending on the location of the visited network, handset should use this new SMSC address to deliver SMS AML to most appropriate PSAP.

The SMSC address in the visited network should be designed based on the following principles:

- SMSC E.164 address should be a combination of Country Code (CC) of the visited country and an emergency short number (112). Using CC of the visited country, roaming handsets should be able to submit SMS AML even if the home operator applies SMS barring such as Call Barring Outgoing International except Home Country (CBOIexHC).
- Access to the SMSC is limited to handsets located on the visited network submitting SMS to Emergency number (e.g. 112).

In this solution, MSC should route AML SMS to the SMSC in the visited country.

MSC should also generate SMS billing records, which should be easily rated to zero like for emergency communication in order to avoid user billing for AML SMS.

Another option that is used today, for example, is to send a message from a phone in the UK with a foreign SIM to the UK AML destination using a "long number": a full length E.164 number including country code, e.g. +44NNNNNNNNN (N representing digits in a normal UK telephone number), which although it looks like a normal mobile phone number is a "virtual mobile number" as it does not terminate on a mobile phone, but can be routed by the hosting mobile network to a network termination point, in this case a PSAP. This avoids the issue of the foreign SIM's home SMSC not being able to route the normal 999 code for UK AML messages back to the UK AML destination. However it does mean that the SMS is not automatically zero charged.

#### 6.3.4.2 Limitation - Limited Service State/National Roaming

In case the citizen initiates an emergency communication but the handset has no coverage from the home MNO, the call is handled by another mobile network operator with signal coverage in that area, even if the handset is not be able to register on this network. In this limited service state it is currently not possible to send an SMS, as the technical standards only allow emergency voice calls (normally without it being possible to supply an MSISDN), nor would transport using HTTPS always be possible (which requires a data subscription to be verified on home network or a Wi-Fi<sup>TM</sup> connection).

#### 6.4 HTTPS

### 6.4.1 Overview of using HTTPS

When HTTPS transport is selected (see clause 8.1), HTTPS POST messages shall be used to transfer the emergency location information and associated data described in annex B. The HTTPS message includes additional fields that cannot be sent via SMS due to the restricted length of the SMS.

The AML endpoint (AML Reception Server in figure 1) provided by the PSAP (see clause 8.1) shall be capable of receiving HTTPS messages and should generally be able to handle messages with missing/malformed fields. It is recommended that, with exception of those fields with key data described in clause 6.2.1, every other field should be considered optional to ease message handling.

Endpoints shall return 2XX success codes to indicate successful reception of the HTTPS message.

In order to be able to match the voice call and the HTTPS message, it is adviced to use both methods, SMS and HTTPS rather than HTTPS only. This way two parameters can be used for this purpose: IMEI and "time of emergency call".

#### 6.4.2 General Format

The web-based AML messages are sent using the HTTPS protocol, which offers encryption and authentication to secure the delivery of location messages. Each message consists of a number of header fields and a body, holding the content for the message. For an AML message it shall use the common format used for web-based forms, sending the media using a MIME type of "application/x-www-form-urlencoded".

### 6.4.3 Security considerations

There are two possible routes for the message to be sent to the Public Safety Answering Point (PSAP). Either the message is sent directly from the handset, or it could be sent via an intermediate server (i.e. not the AML endpoint server):

- a) If direct from the handset, the handset's Operating System (OS) will not be expected to provide any extra header information in the message.
- NOTE: The PSAP should make sure their server is robust enough to handle false messages, badly formatted messages and denial of service attacks, since it should be available to any other node on the internet.
- b) If the messages are sent via an intermediate server it should include the extra header fields specified in the detailed format description in clause 6.4.4. These will help confirm the sender and categorize the messages. In addition the PSAP server would only need to open its firewall to the intermediate server, so PSAPs would have a more trusted connection.

In either case a signed certificate shall be provided by the PSAP server to assure the handset or intermediate server that the data is being sent to a valid receiver.

#### 6.4.4 Header

The HTTPS header contains a number of standard fields, including content-type, content-language and so on.

As noted above, if an Intermediate Server is being used it is also recommended to include extra header fields to help deal with the messages. A password would increase security slightly, a message type would help the PSAP categorize messages in terms of the source operating system, and a message ID would allow the intermediate server to resend messages in case of failure or to send to multiple PSAP servers to improve resilience. (It is recommended that a PSAP has at least two servers and an intermediate server sends to both for resilience.)

### 6.4.5 Body

The body of the message shall consist of a number of name-value pairs, just as for any web-based form application. These shall hold the values sent from the handset, including location details and handset identification. This is not a fixed length message and not all name/value pairs are required as detailed in annex B.

#### 6.4.6 Detailed Format

#### 6.4.6.1 Header

The following fields should be added to the HTTPS header by an intermediate server to help the PSAP in dealing with the message.

Table 1

Name	Format	Description
MsgType	String up to 16 chars	Operating System used by originating handset
Password	String up to 16 chars	Simple string agreed between service provider and PSAP as an extra confirmation of the source system
AMLMsgID		Unique ID to identify the message being forwarded. Reused if sending to multiple servers or resending a failed message

#### 6.4.6.2 Body

The data should come through in the body of the POST message as a block of text following the x-www-form-urlencoded format: using the & character as a field separator and the = character to separate field name and value. A portion of the message will look like this:

....location\_time=1471528826884&cell\_home\_mcc=234&device\_imsi=234109003946194&cell\_home\_mnc=10....

If the field values contain any reserved characters (such as & which is used with specific meaning in this MIME type) they should be replaced using the form %XX, where XX is the hexadecimal value for the character in the ASCII character set. Space characters should be replaced with a plus sign, +.

Table B.1 shows the fields to be used in the message. Note that if it has not been possible to determine the location, the location\_source is described as Unknown and then the latitude, longitude, radius and accuracy should still be included but the values set to zeroes.

## 6.4.7 Receipt of HTTPS Message by PSAP

#### 6.4.7.1 Overview of message receipt

To receive HTTPS messages PSAPs shall implement a web server application that receives the HTTPS messages.

#### 6.4.7.2 Example Message Sequence

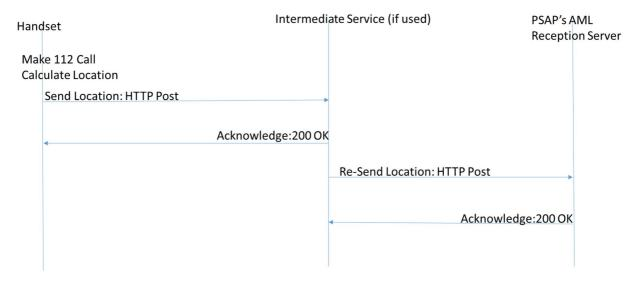


Figure 4

#### 6.4.7.3 Example Message Content

The following text shows an example message body from an HTTPS message, including the optional fields (for example device\_model). Note that there are no spaces in the text.

 $\label{location_longitude} $$V=1\&device_number=\$2B447477593102\&location_latitude=55.85732\&location_longitude=-4.26325\&location_time=1476189444435\&location_accuracy=10.4\&location_source=GPS\&location_confidence=83\&location_altitude=0.0\&device_model=ABC+ABC+Detente+530\&device_imei=354773072099116\&device_imsi=234159176307582\&cell_home_mcc=234\&cell_home_mcc=15\&cell_network_mcc=234\&cell_network_mnc=15$ 

#### 6.4.7.4 Response Values

The standard HTTP values shall be used for the response message from the PSAP server. In particular the following values shall be used:

- 200 OK, and other 2XX codes should also be accepted.
- 400 bad format.
- 401 authentication failed.
- 500 internal server error.

The HTTP response code should only be used to signal the success/failure of the HTTP request itself, not delivery of the message content to the PSAP.

#### 6.4.8 Limitations

#### 6.4.8.1 Availability of MSISDN

Emergency services need to be able to match the voice call with the data message, and to do so they can use the Mobile Station International Subscriber Directory Number (MSISDN). In some instances, the MSISDN can be accessed by the handset's AML functionality (e.g. from the SIM card or information entered by the subscriber) and it shall therefore be included in the HTTPS data. However, in other instances the MSISDN is not accessible and therefore emergency services cannot directly match the voice call with the location data string.

One option to allow matching is to receive AML messages using both SMS and HTTPS, then to match them by using the IMEI information received in both, and then match to the emergency voice call using the MSISDN within the SMS message. This can be useful if the PSAP requires the additional fields present in the HTTPS message, but not within the SMS message.

#### 6.4.8.2 Data connectivity

There is required to be a data connection for the HTTPS method to be used, which can be provided by either an authorized connection to the 3GPP network or to a Wi-Fi<sup>TM</sup> access point. For the 3GPP connection the user may also need to have credit to support a chargeable transaction, as it is not thought to be readily possible to ensure zero rating for the HTTPS message.

## 7 Mobile Network capabilities

## 7.1 Simultaneous SMS/HTTPS and emergency voice

As an important development consideration, AML functionality shall not interfere with the voice emergency communication.

The mobile network shall be able to simultaneously support a standard 3GPP emergency voice call, establishment of GNSS/Wi-Fi<sup>TM</sup> location and AML transmission to the PSAP by the chosen transport mechanism (at least SMS and HTTPS as described in clauses 6.3 and 6.4).

The mobile network shall fully support all SMS mechanisms following normal SMS standards (ETSI TS 123 040 [1]).

NOTE: End users may not be charged for 112 calls - this regulatory requirement can be met for AML SMSs not incurring a charge when 112 is called, but it is understood that this cannot yet be assured for AML HTTPS messages.

## 8 Operational Guidance

## 8.1 PSAP reception of location (location endpoint)

Emergency services are organized differently in each country. In some countries there is only one centralized PSAP receiving all 112 calls from all areas of the country, but in others, there is one PSAP for each region or for each province.

The AML information is sent to a single AML end-point for each country which is very straightforward in the case of having a centralized PSAP. In other cases, other methods may be needed to allow the SMS or HTTPS post (data connection) to be accessed by the same PSAP as where the voice has been received. Methods to be considered are as follows:

- A centralized server (AML end-point) decodes the AML message, reads the location and compares this location with the routing tables for 112 calls. This server takes the decision where to send the AML data and forwards/pushes the data to the appropriate PSAP for the location involved.
- AML messages are received by a centralized server that is accessible by regional PSAPs. For each call it
  receives, a regional PSAP queries the centralized server to query if an AML location is available for a
  particular call.

PSAPs providing the AML end-point server(s) for a country shall contact Handset OS providers to indicate when they are ready to receive AML information, to provide emergency numbers for which AML information shall be sent and to confirm which transport method and AML format(s) they can handle - see clauses 6.2 and 6.3.

To assist with compatibility, the PSAP end-point servers shall be able to process the attributes in any order in which they are received. Servers shall also be able to ignore any attributes that are not recognized while still processing the other attributes.

NOTE: Some SMS aggregators - see figure 1 - may not automatically be able to decode the "Data SMS" as they may assume normal encoding, so that if such a provider is used, it may be necessary to draw attention to the use of the specific form of encoding as detailed in clause 6.2.1.

## 9 Next Generation 112

Communication Provider networks and PSAPs are moving to SIP as part of their migration to Next Generation 112. When VoLTE or VoNR are used for emergency communications, SIP signaling is used for call origination and management and also conveyance of location per IETF RFC 6442 [3].

ETSI TS 103 479 [5] defines how to convey location when using SIP.

# Annex A (normative): SMS Format

Unless explicitly stated in the description data, values should not include white space or zero padded values. Data should be passed using the GSM 7-bit character set as described in clause 6.3.2.

The status (M = mandatory or O = optional) of all fields in the SMS format are indicated in the corresponding "Status" column in the below table. The order of the fields is not fixed.

Table A.1

Attribute	Status	Attribute Name	Attribute Size chars Name	Attribute Size chars Value (Max)	Attribute Size chars Total incl '='	Attribute Description and Examples
Header	M	A"ML	4	3	8	The header shall appear at the beginning of the SMS message as it is used to differentiate AML messages from other emergency SMS messages The header shall be in upper case and have a double quotes character (") in the character 2 position. The attribute value will indicate the interface version number. No left padding with zeros is required. The value field is a maximum of three characters allowing iterations of the interface if required.  An example of the Header would be
l address la					10	A"ML=1;lt=
Latitude Longitude	M M	lt Ig	2	9 10	12	The WGS84 latitude and longitude of the centre of the location area given in decimal
Longitude	IVI	Φ	2			degrees using 5 decimal places giving resolution to 1,1 metres.  The format of the attribute value will be <sign><decimal degrees="">where:</decimal></sign>

Attribute	Status	Attribute Name	Attribute Size chars Name	Attribute Size chars Value (Max)	Attribute Size chars Total incl '='	Attribute Description and Examples
Radius	M	rd	2	5	8	The radius of the location area in metres. This field is all numeric. An example of a radius attribute is given below576;rd=50;top= If it is not possible to determine a location the SMS should still be sent with a radius set to 'N' and a positioning method set to 'N'.
Time of Positioning (ToP)	M	top	3	14	18	The date and time that the handset determined the location area specified in UTC . This shall be the time that location was determined and no other time. The field format is YYYYMMDDhhmmss Where: YYYYY is the year.  MM is the month in the range 01 to 12. DD is the day in the range 01 to 31 hh is the hour in the range 00 to 23 mm is the minute in the range 00 to 59 ss is the second in the range 00 to 59. An example of a Time of Position attribute is shown below:;top=20130717175329; When the handset is unable to determine its location the ToP should be the date and time that the location process was deemed to have failed.
Level Of Confidence (LOC)	M	Ic	2	2		It is recognized that methods for determining mobile handset location are not infallible. Terrain and weather conditions introduce a margin of error into location calculations. Different methods will have different error factors that need to be communicated to the Emergency Services. The Level of Confidence is a percentage probability that the mobile handset is within the area being communicated, for example a 95 % value tells the Emergency Services that there is a 5 % probability that the caller is not within the location area specified by the lat, long and radius values. It is assumed that it is not possible to achieve 100 % certainty hence the two character field.  An example of a Level Of Confidence (LOC) message is shown below:=50;Ic=95;pm=  If it is not possible to determine the location the SMS should still be sent with a level of confidence set to 0 (zero).
Positioning Method	М	pm	2	1	4	The method used to determine the location area. A single upper case character that can be one of:  G - GNSS or AGNSS.  W - Wi-Fi <sup>TM</sup> signals  C - Cell  N - It has not been possible to determine the location.  An example of a Positioning Method attribute is shown below:lc=95;pm=G;si=
Partial Internation al Mobile Subscriber Identity (IMSI)	M	si	2	15	18	A partial SIM card identifier of the handset that has made the emergency communication MCC/MNC only=G;si=23411000000000;ei=

Attribute	Status	Attribute Name	Attribute Size chars Name	Attribute Size chars Value (Max)	Attribute Size chars Total incl '='	Attribute Description and Examples
Internation al Mobile Equipment Identity (IMEI)	M	ei	2	16	19	The identifier of the handset that made the emergency communication55;ei=356708041746734;ml or, optionally when SMS only is used, a partial IMEI identifier of the handset has made emergency communication that would identify the handset model55;ei=356708040000000;ml
MCC	M	mcc	3	3	7	Mobile Country Code, used to determine the network country that the emergency communication was made on34;mcc=234;mnc
MNC	M	mnc	3	3	7	Mobile Network Code, used to determine the mobile network used to make the emergency communication. In most cases this will be the home network MNC but in some cases will be another network code. It is important that this field is filled in correctly as it will be used to identify data relating to national roaming calls234;mnc=11;ml=
Message Length	M	ml	2	3	6	The length of the entire SMS message including the header and the length attribute.  The message length name shall be in lower case and the value shall be all numeric. An example of the message length message would be;ml=124
Altitude	0	al	2	9	12	Altitude (above WGS84 reference ellipsoid) If it is not possible to determine a location the SMS should still be sent but with the Altitude value of 0 and with the positioning method set to N;al=4.0;
Time of Communic ation (ToC)	0	toc	3	14	18	The date and time that the handset determined the location area specified in UTC . This shall be the time when the call was launched by the caller and no other time. The field format is YYYYMMDDhhmmss Where: YYYY is the year. MM is the month in the range 01 to 12. DD is the day in the range 01 to 31 hh is the hour in the range 00 to 23 mm is the minute in the range 00 to 59 ss is the second in the range 00 to 59. An example of a Time of Communication attribute is shown below:;toc=20130717175329;

# Annex B (normative): HTTPS message format

## B.1 HTTPS fields

The status (M = mandatory or O = optional) of all fields in the HTTPS format are indicated in the corresponding "Status" column in table B.1. The order of the fields is not fixed.

If an AML endpoint received proprietary AML fields (e.g. thunderbird\_version), which are not defined in table B.1, those proprietary AML fields can either be considered or ignored by the AML endpoint, but the proprietary AML fields shall not cause the entire AML message to be ignored or discarded.

Table B.1

Key	SMS equivalent field	Attribute (Value)	Units	Status	Example(s)
V	A"ML	Header (Version)	-	М	1
location_latitude	lt	Latitude (WGS 84) If unable to determine location, return +00.00000	degrees	M	37.4217845
location_longitude	lg	Longitude (WGS 84) If unable to determine location, return +000.00000	degrees	M	-122.0847413
location_accuracy	rd	Accuracy (Radius of circle describing location centred on Lat, Long) If unable to determine location, return 0	metres	М	20.0
location_time	top	Time of Positioning - Timestamp of location	ms (unix time)	М	1438102600123
location_confidence	lc	Level of Confidence in location accuracy	Percentage divided by 100 (0-1)	М	.6827
location_source	pm	Positioning Method- Location Source (gps, Wi-Fi <sup>TM</sup> , cell, unknown) "gps" is used to indicate GNSS or AGNSS, and "unknown" if it has not been possible to determine the location	-	M	gps
device_imsi	si	IMSI	-	М	234112579377451
device_imei	ei	IMEI	-	М	355458061005220
cell_network_mcc	mcc	Network MCC	-	М	234
cell_network_mnc	mnc	Network MNC	-	M	11
location_altitude al		Altitude (above WGS84 reference ellipsoid) If unable to determine location, return 0	metres	0	4.0
time	toc	Timestamp of beginning of call (ms since 1 Jan 1970)	ms (unix time)	0	1438101600123
emergency_number	-	Emergency number dialled	-	0	112

Key	SMS equivalent field	Attribute (Value)	Units	Status	Example(s)
source	-	Source of activation (CALL, SMS)	-	0	CALL
Handset OS_version	-	Version number for OS module supporting AML	-	0	2 800
gt_location_latitude	-	Ground truth latitude (for testing) (WGS 84)	degrees	0	37.4217829
gt_location_longitude	-	Ground truth longitude(for testing) (WGS84)	degrees	0	-122.0884413
location_vertical_acc uracy	-	Vertical accuracy (Indicates the vertical variance, plus or minus, from given altitude)	metres	0	2.5
location_bearing	-	Bearing (horizontal)	degrees	0	156.7
location_speed	-	Speed (horizontal)	metres/second	0	1.2
device_number	Device phone nur (MSISDN as repo by handset)		-	0	+1438101600
device_model	-	Device model	-	0	device model
device_iccid	-	ICCID	-	0	89148000001466 362977
cell_home_mcc	cell_home_mcc - (from the device's IMSI)		-	0	234
Cell_home_mnc - Home MNC (from the device's IMSI)		(from the device's IMSI)	-	0	11
NOTE: A "." is used	I for the decima	al marker separating the	integer part from t	he fractiona	l part.

## Annex C (informative): Management of location best practice by PSAPs

Handset locations obtained through the AML functionality should be displayed on call-taker positions as location circles of specific radius and with a level of confidence that a caller is within the circle provided.

If possible locations displayed should also identify if AML message was the source and whether the location is based mainly on GNSS, on WiFi or on mobile network cell information.

PSAPs should ensure the call takers/call handlers understand that the handset locations are the same as they see on their own smartphones when using mapping applications.

PSAPs should train the call takers/handlers how to most effectively use the handset location - still using verbal confirmation with the caller wherever possible, and taking into account the location provided by mobile networks (often simply using basic cell coverage information). This comparison between handset and network location may be done visually - so PSAP call takers see both location circles - which provides additional validation of any handset location information provided (as it will normally be consistent with the network location).

Rules for how to resolve conflict, e.g. if handset and network circles are completely separate, will need to be provided, as neither is guaranteed to be 100 % accurate and will depend, for example, on quality of information provided by networks or on whether AML location is mainly derived from GNSS information. Typically GNSS location estimates obtained by handsets in open-sky environments are expected to be more precise, accurate and reliable than other technologies. However, in some situations, such as dense urban or indoor scenarios, this may not always be the case and handset location providers indicate this by using a larger radius (with their normal levels of confidence - see note).

So PSAP call takers should particularly note both the radius of location circles and the level of confidence that a caller is within that circle, as well as (if provided to call takers) whether the location circle is predominantly based on GNSS, WiFi or Cell information.

PSAPs should ensure that call handling systems allow call takers to match the coordinates provided as part of the handset locations:

- a) directly to nearby civic locations used within PSAP databases; or
- b) with a free text description added if more appropriate, e.g. '100 metres west' of {Nearest Property, or Road Junction, as matched by local address database}.

This assists if locations need to be relayed verbally to responding resources.

NOTE: Handset/OS providers should use a high-enough level of confidence so as to meaningfully focus the location circle estimated to contain the caller, while reducing the chances of a PSAP call taker mis-estimating the user's true location, which may be outside the circle (even if just outside).

## History

Document history				
V1.1.1	December 2019	Publication		
V1.2.1	April 2022	Publication		
V1.3.1	March 2023	Publication		